


RECORDER'S MEMO: Legibility of writing, typing or printing for reproductive purpose may be unsatisfactory in this document when received.

O.R. 1586 PG 2039

THE INLETS, A CONDOMINIUM SECTION ONE

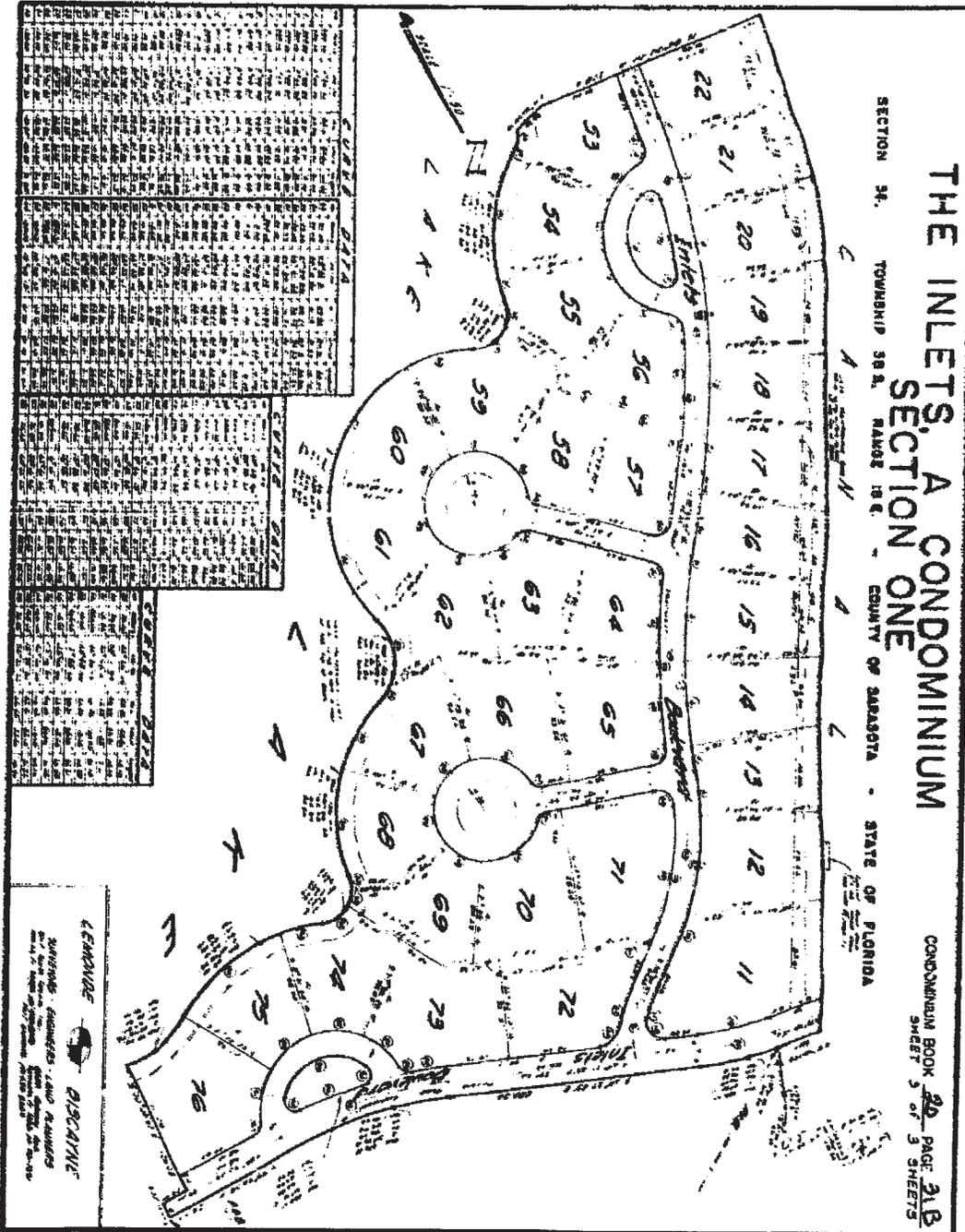
SECTION 36, TOWNSHIP 36S, RANGE 18E - COUNTY OF SARASOTA - STATE OF FLORIDA

CONDOMINIUM BOOK 20 PAGE 21A
SHEET 2 of 3 SHEETS



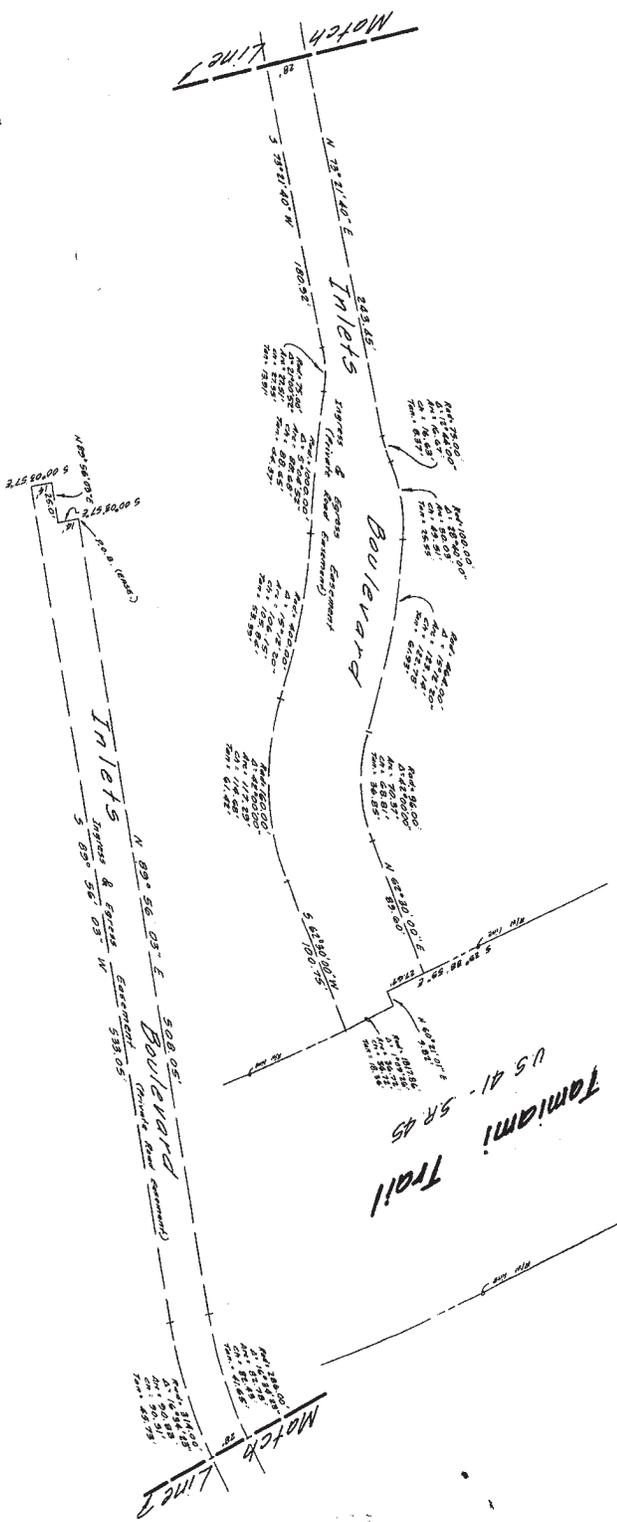

LEMONDE
 ALBONIANE
 ENGINEERS ARCHITECTS LAND SURVEYORS
 1100 1/2 AVENUE SOUTH, SUITE 100, SARASOTA, FL 34236
 PHONE: 941-552-1100 FAX: 941-552-1101
 WWW.LEMONDEALBONIANE.COM

RECORDER'S MEMO: Legibility of writing, typing or printing for reproductive purpose may be unsatisfactory in this document when received.



THE INLETS, A CONDOMINIUM SECTION ONE

SECTION 36, TOWNSHIP 38 S., RANGE 18 E. - COUNTY OF SARASOTA - STATE OF FLORIDA

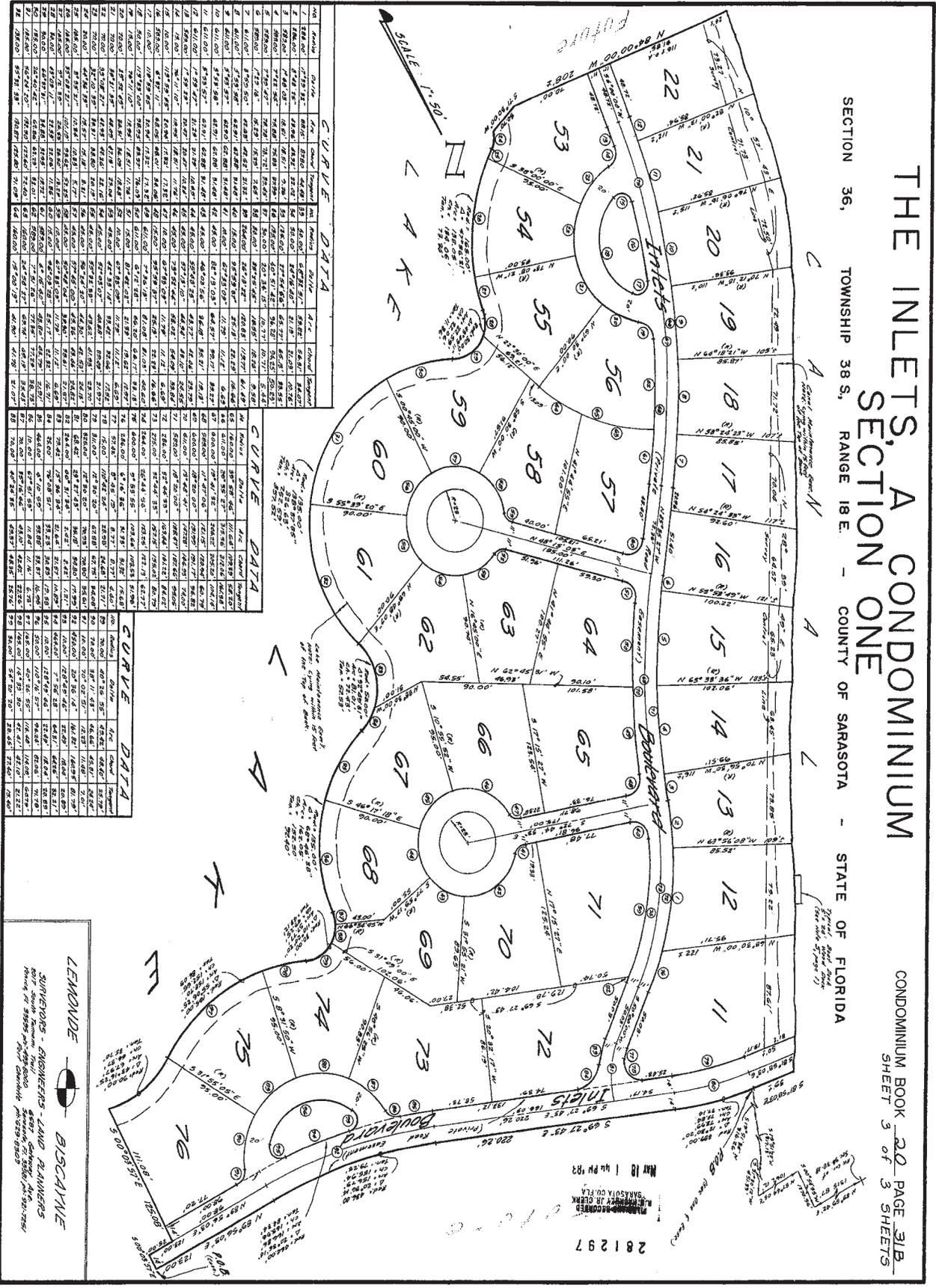


LEMONDE  BISCAYNE
 SURVEYORS - ENGINEERS - LAND PLANNERS
 202 South Boulevard, Tallahassee, Florida 32301
 Phone: 904-833-1111 Fax: 904-833-1112

THE INLETS, A CONDOMINIUM SECTION ONE

SECTION 36, TOWNSHIP 38 S, RANGE 18 E - COUNTY OF SARASOTA - STATE OF FLORIDA

CONDOMINIUM BOOK 20 PAGE 31B
SHEET 3 OF 3 SHEETS



CURVE DATA

NO.	BEARING	DISTANCE	CHORD	ARC	ANGLE
1	N 89° 52' 00" E	100.00	100.00	180.00	180.00
2	N 89° 52' 00" E	100.00	100.00	180.00	180.00
3	N 89° 52' 00" E	100.00	100.00	180.00	180.00
4	N 89° 52' 00" E	100.00	100.00	180.00	180.00
5	N 89° 52' 00" E	100.00	100.00	180.00	180.00
6	N 89° 52' 00" E	100.00	100.00	180.00	180.00
7	N 89° 52' 00" E	100.00	100.00	180.00	180.00
8	N 89° 52' 00" E	100.00	100.00	180.00	180.00
9	N 89° 52' 00" E	100.00	100.00	180.00	180.00
10	N 89° 52' 00" E	100.00	100.00	180.00	180.00
11	N 89° 52' 00" E	100.00	100.00	180.00	180.00
12	N 89° 52' 00" E	100.00	100.00	180.00	180.00
13	N 89° 52' 00" E	100.00	100.00	180.00	180.00
14	N 89° 52' 00" E	100.00	100.00	180.00	180.00
15	N 89° 52' 00" E	100.00	100.00	180.00	180.00
16	N 89° 52' 00" E	100.00	100.00	180.00	180.00
17	N 89° 52' 00" E	100.00	100.00	180.00	180.00
18	N 89° 52' 00" E	100.00	100.00	180.00	180.00
19	N 89° 52' 00" E	100.00	100.00	180.00	180.00
20	N 89° 52' 00" E	100.00	100.00	180.00	180.00
21	N 89° 52' 00" E	100.00	100.00	180.00	180.00
22	N 89° 52' 00" E	100.00	100.00	180.00	180.00

CURVE DATA

NO.	BEARING	DISTANCE	CHORD	ARC	ANGLE
1	N 89° 52' 00" E	100.00	100.00	180.00	180.00
2	N 89° 52' 00" E	100.00	100.00	180.00	180.00
3	N 89° 52' 00" E	100.00	100.00	180.00	180.00
4	N 89° 52' 00" E	100.00	100.00	180.00	180.00
5	N 89° 52' 00" E	100.00	100.00	180.00	180.00
6	N 89° 52' 00" E	100.00	100.00	180.00	180.00
7	N 89° 52' 00" E	100.00	100.00	180.00	180.00
8	N 89° 52' 00" E	100.00	100.00	180.00	180.00
9	N 89° 52' 00" E	100.00	100.00	180.00	180.00
10	N 89° 52' 00" E	100.00	100.00	180.00	180.00
11	N 89° 52' 00" E	100.00	100.00	180.00	180.00
12	N 89° 52' 00" E	100.00	100.00	180.00	180.00
13	N 89° 52' 00" E	100.00	100.00	180.00	180.00
14	N 89° 52' 00" E	100.00	100.00	180.00	180.00
15	N 89° 52' 00" E	100.00	100.00	180.00	180.00
16	N 89° 52' 00" E	100.00	100.00	180.00	180.00
17	N 89° 52' 00" E	100.00	100.00	180.00	180.00
18	N 89° 52' 00" E	100.00	100.00	180.00	180.00
19	N 89° 52' 00" E	100.00	100.00	180.00	180.00
20	N 89° 52' 00" E	100.00	100.00	180.00	180.00
21	N 89° 52' 00" E	100.00	100.00	180.00	180.00
22	N 89° 52' 00" E	100.00	100.00	180.00	180.00

CURVE DATA

NO.	BEARING	DISTANCE	CHORD	ARC	ANGLE
1	N 89° 52' 00" E	100.00	100.00	180.00	180.00
2	N 89° 52' 00" E	100.00	100.00	180.00	180.00
3	N 89° 52' 00" E	100.00	100.00	180.00	180.00
4	N 89° 52' 00" E	100.00	100.00	180.00	180.00
5	N 89° 52' 00" E	100.00	100.00	180.00	180.00
6	N 89° 52' 00" E	100.00	100.00	180.00	180.00
7	N 89° 52' 00" E	100.00	100.00	180.00	180.00
8	N 89° 52' 00" E	100.00	100.00	180.00	180.00
9	N 89° 52' 00" E	100.00	100.00	180.00	180.00
10	N 89° 52' 00" E	100.00	100.00	180.00	180.00
11	N 89° 52' 00" E	100.00	100.00	180.00	180.00
12	N 89° 52' 00" E	100.00	100.00	180.00	180.00
13	N 89° 52' 00" E	100.00	100.00	180.00	180.00
14	N 89° 52' 00" E	100.00	100.00	180.00	180.00
15	N 89° 52' 00" E	100.00	100.00	180.00	180.00
16	N 89° 52' 00" E	100.00	100.00	180.00	180.00
17	N 89° 52' 00" E	100.00	100.00	180.00	180.00
18	N 89° 52' 00" E	100.00	100.00	180.00	180.00
19	N 89° 52' 00" E	100.00	100.00	180.00	180.00
20	N 89° 52' 00" E	100.00	100.00	180.00	180.00
21	N 89° 52' 00" E	100.00	100.00	180.00	180.00
22	N 89° 52' 00" E	100.00	100.00	180.00	180.00

LEMONADE BISCAYNE

SURVEYORS - ARCHITECTS - LAND PLANNERS

307 South Tamiami Trail, Suite 400, Sarasota, FL 34236

Phone: 941-552-1111 Fax: 941-552-1112

MAY 18 1 44 PM '83
281297